


Picture Cards 1A













Picture Cards 1A



Flamborough, East Riding of Yorkshire



Hartland Point, Devon



Old Harry Rocks, Dorset



Bempton Cliffs, Yorkshire



Elegug Stack Bay, Pembrokeshire



Old Man of Hoy, Orkney Islands

UK Map Sheet




Describe how you think these different coastal areas were formed.





Neist Point, Skye



St. Michael's Mount, Cornwall



Chesil Beach, Dorset

erosion landform deposits deposition landform sediment cliffs

waves beach wind

Worksheet 1B

:	
Use an interactive You will ne	map to help you answer these questions. Seed to be able to zoom in and out.
What is the coast like in	Kynance Cove, Cornwall, England?
Name three coastal tow	ns in Tunisia:
Why do you think Lagund holiday-makers?	a Beach in California, USA, is popular with sun-bathers and
What is the most southe	ern coastal town in Australia? What is the coast like there?
What is the coast like ne	ear Wick, Scotland?
What is the coast of Rai	rotonga (one of the Cook Islands) like?